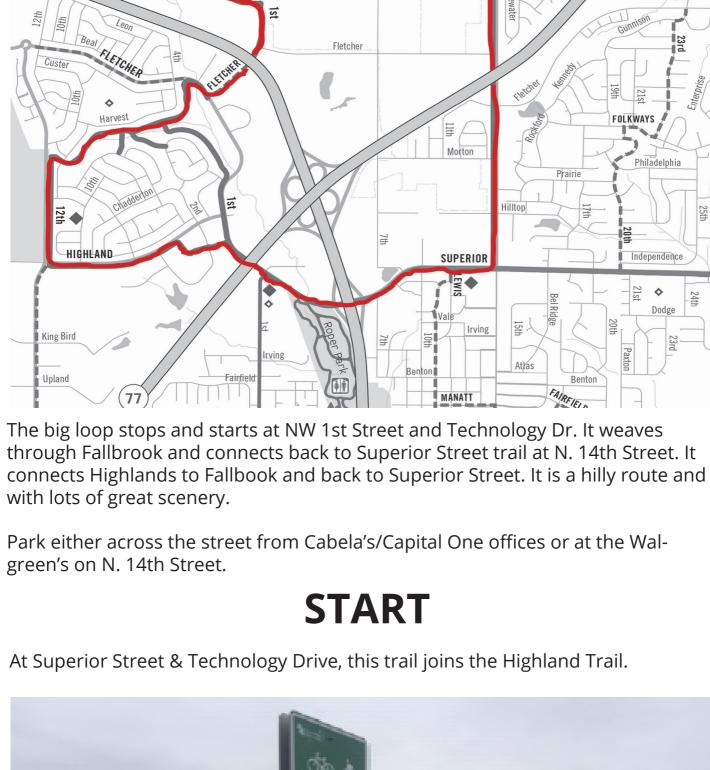


Highlands Loop, Roper Park Loop, **Superior Street Trail Highlands Large Loop 7.99 miles**


80 Wildcat

Humphrey Pennsylvania



This is just after you leave. Go left at the sign.

Go right. This sign will take you to W. Fletcher Avenue.

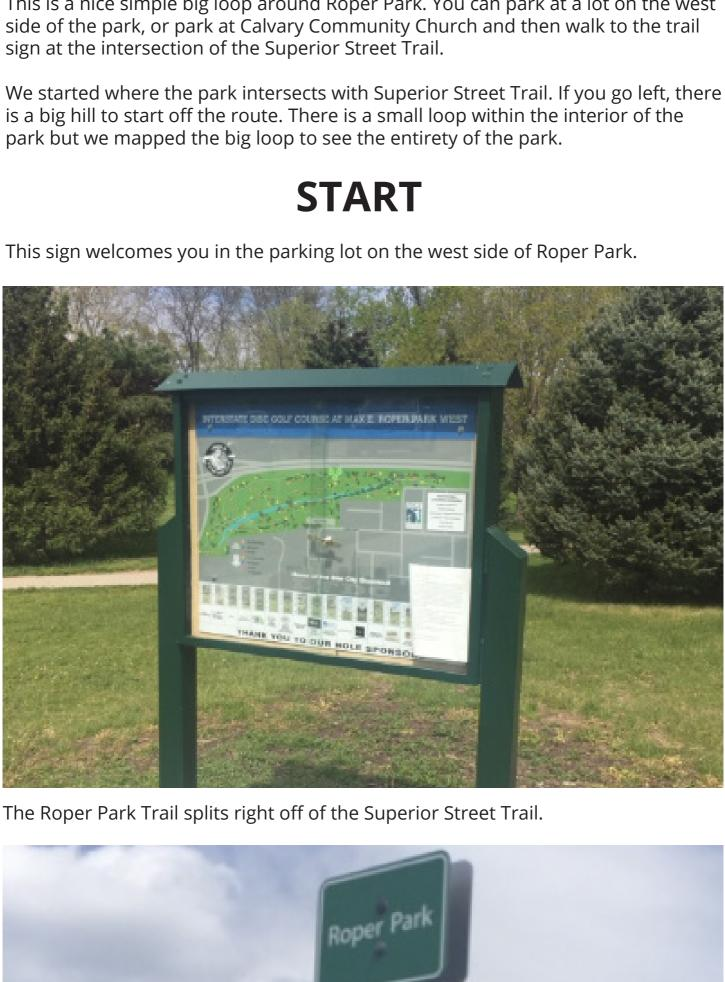






This is the point where 14th Street goes under Superior Street to meet back up

with the Superior Street Trail. Note: when you exit the underpass go left to loop back up on Superior Street. Take the Superior Street Trail west back to the sign.



SUPERIOR STREET TRAIL 4.34 MILES

CLEVELAND

MADISON #

38th 8th 15th HUNTINGTON

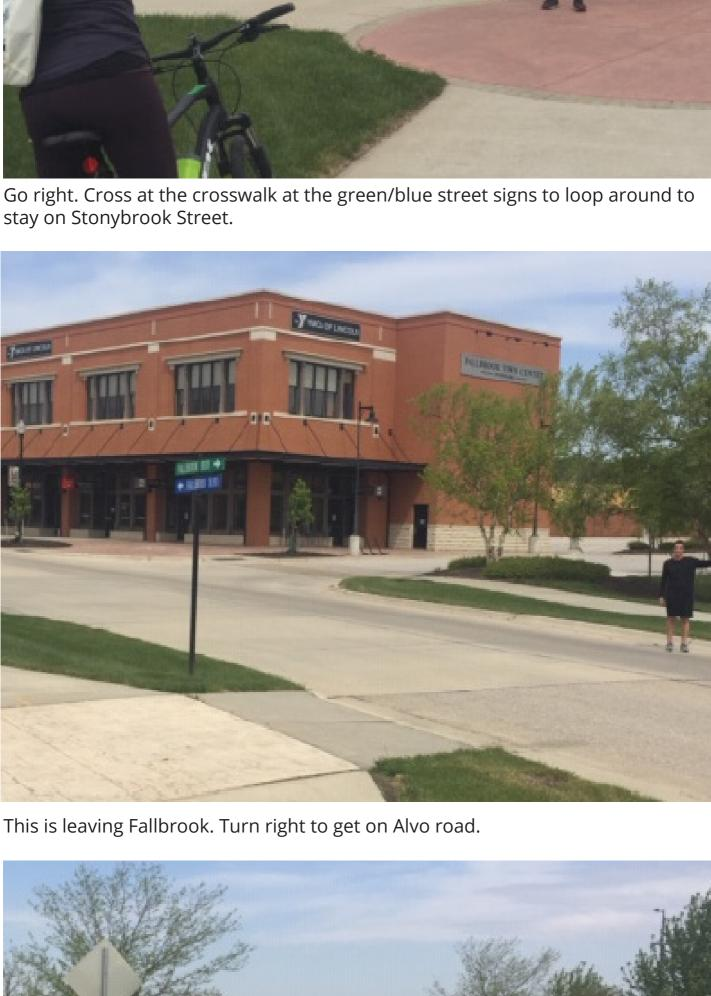
33rd

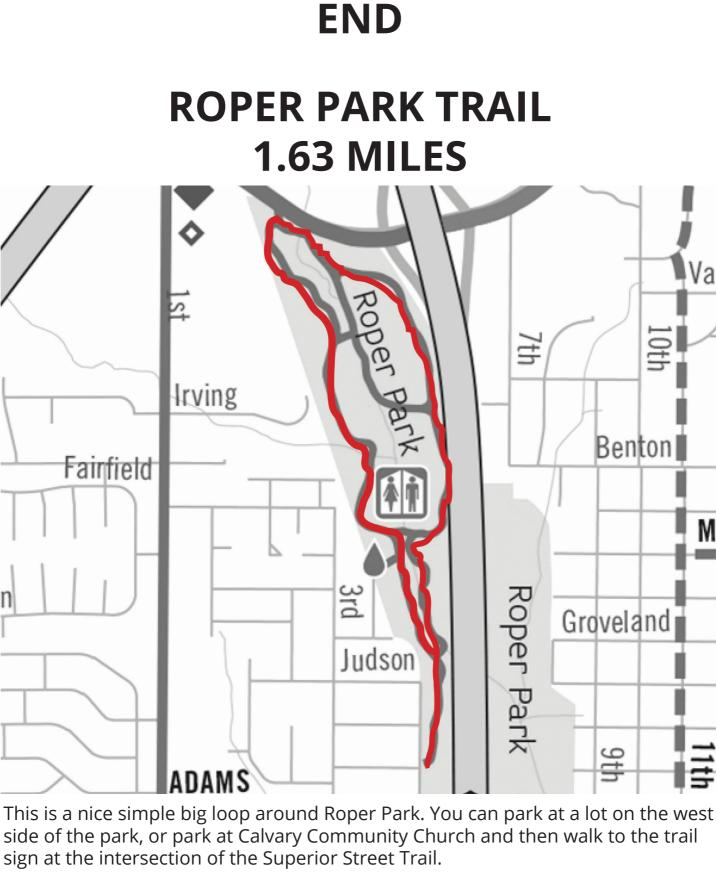


You'll find this sign at the east end of the trail. You can park across from Cabela's/

Capital One offices, or at Calvary Community Church, which is about .25 miles

END THANK YOU





Superior Street Trail

END

CORNHUSKER HWY

UNL Innovation Campus

RNHUSKER HWY

THERESA 29

This trail runs down Superior Street. At the east end is the intersection of Superior, Havelock and Cornhusker Highway – you'll see the trail sign on the southwest



Stay safe, active & healthy. We look forward to seeing you on the trails!

from the trail sign, but closer to the Roper Park Trail.